The Legacy & Challenges (and Future) of Seafloor Sampling


Dan Fornari

Emeritus Research Scholar
Geology and Geophysics Dept.
Woods Hole Oceanographic Institution

- why we did it, where we did it, how we did it, could we have done it better (then),
 are we doing it (can we do it) better now and in the future....
- a key to seafloor sampling (or any scientific sampling) is properly establishing the context for the sample: location, environment, association (e.g., with biology or geochemical processes – hydrothermal vents or cold seeps)
- in the ocean that means high-resolution mapping to determine where you want to collect the sample from, and how it relates to surrounding features, lithologies and earth/ocean phenomena








HMS *Challenger* – 1872 –St. Thomas Harbor

RV *Vema* – 1953-1981

Sampling the Ocean Floor for ~>150 yrs





3.5 kHz echosounder record – interpreting acoustic returns from the seafloor and implications for how to sample it



Sampling methods appropriate to the terrain and scope of research problem



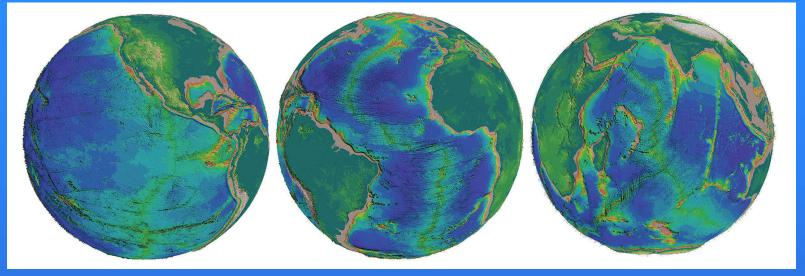


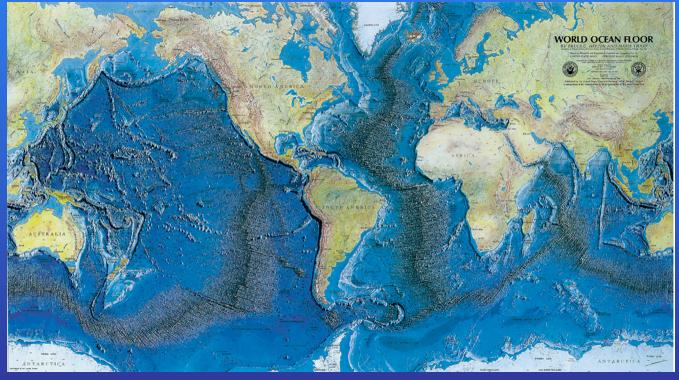
Basalt lava flows – Iceland (bottom right)

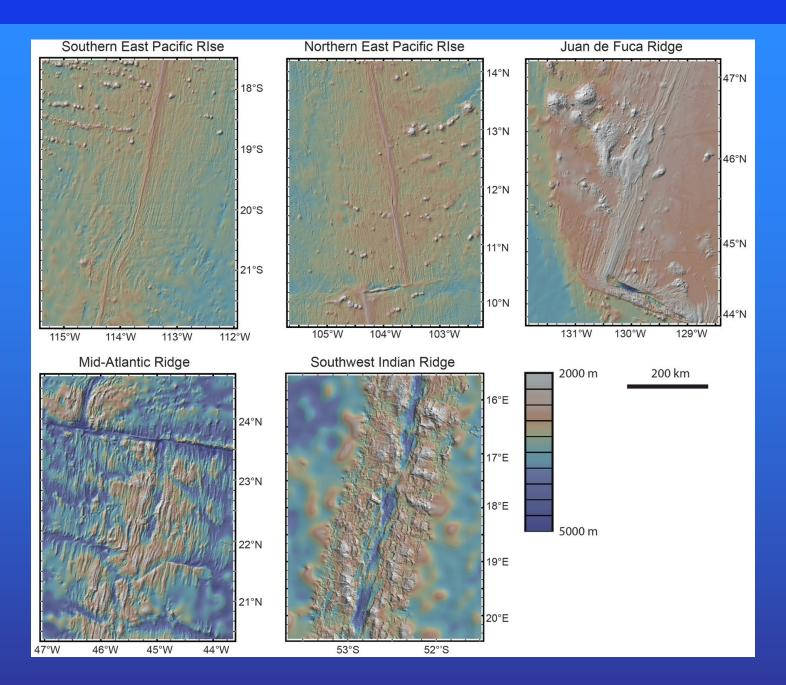


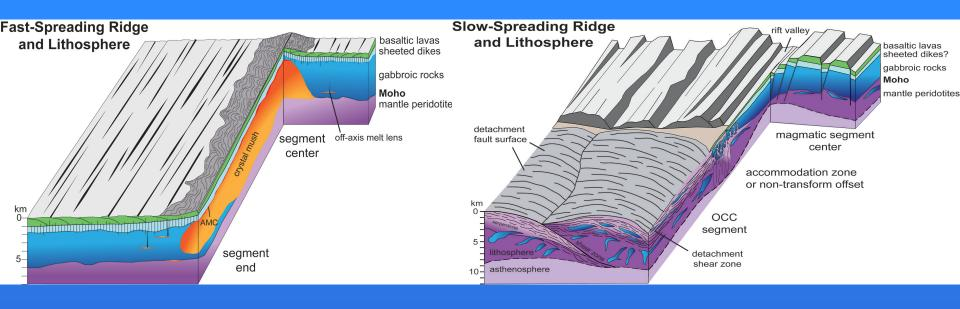


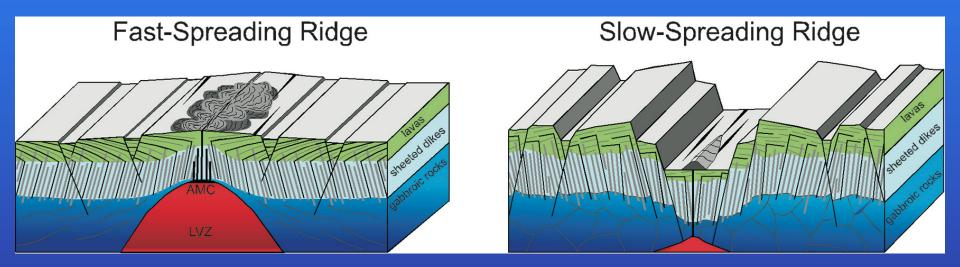
J. Karson

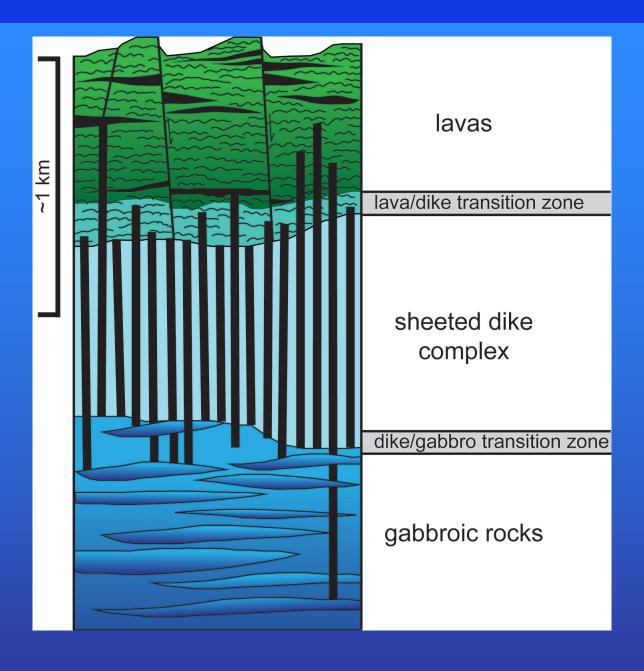













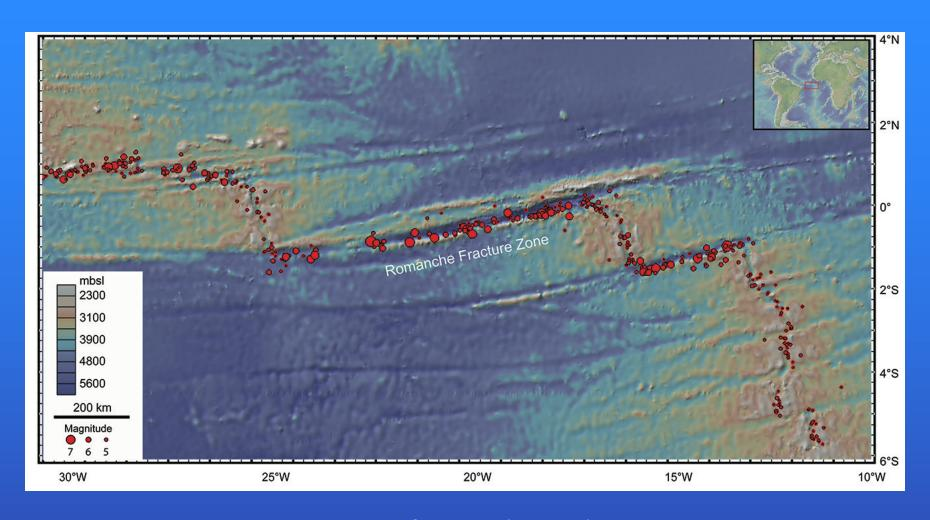




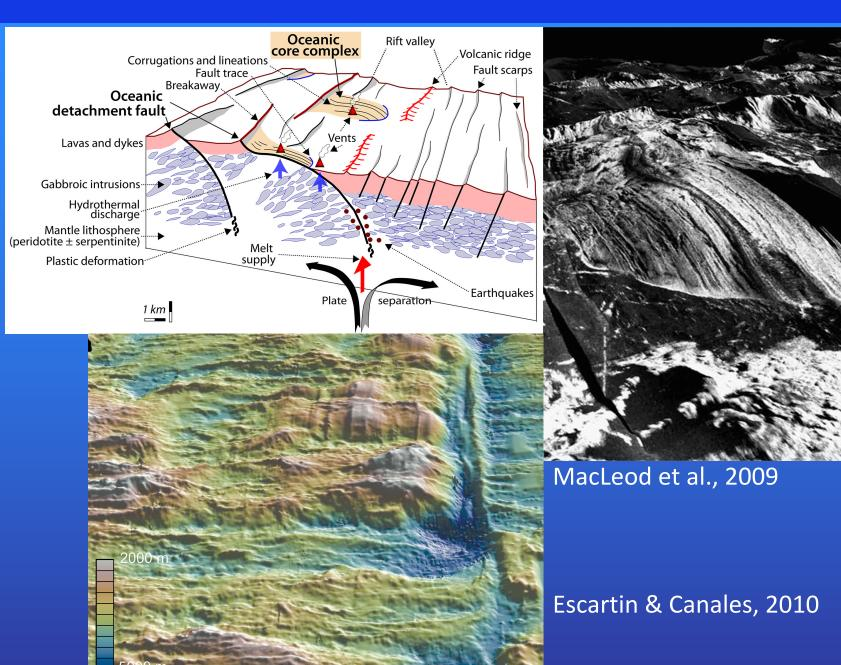
Icelandic dike (left). (right) Alvin sampling dike exposures in Hess Deep Rift – J. Karson




East Pacific Rise – view to the North – Siqueiros, Clipperton to Orozco

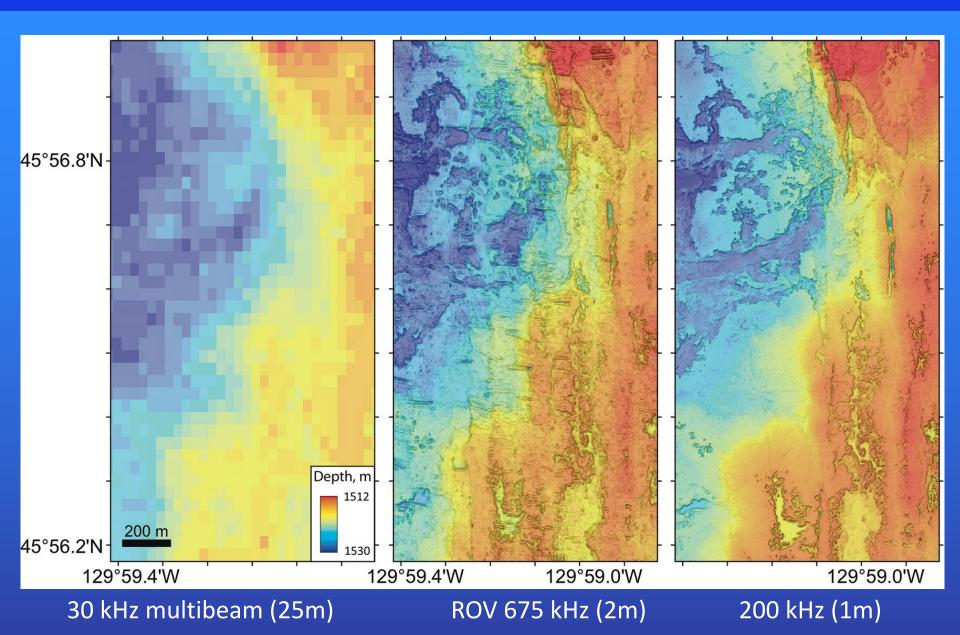


Fracture Zones, Transform Faults, Triple-Junction Deeps Important (Sampling) Windows into Oceanic Crust





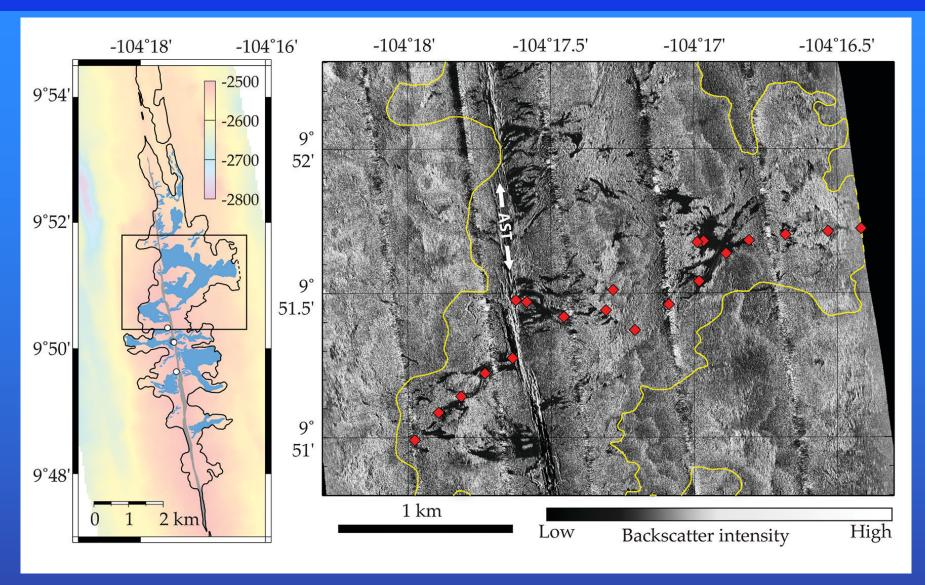
Gabbroic rock outcrops in OCCs, Kane transform and Atlantis Bank – J. Karson




Caress et al., 2012 – Axial Smt.



2011 lava flow on Axial Smt. overlying older, sediment covered flows

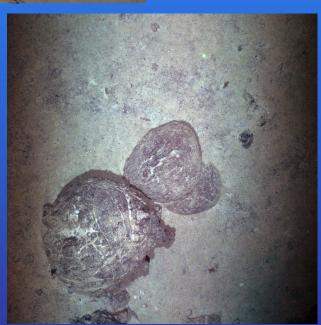


EPR 9° 50'N lava channel – ROV Jason sampling of lava from eruptive fissure to downslope channel terminus (Soule et al., 2012).

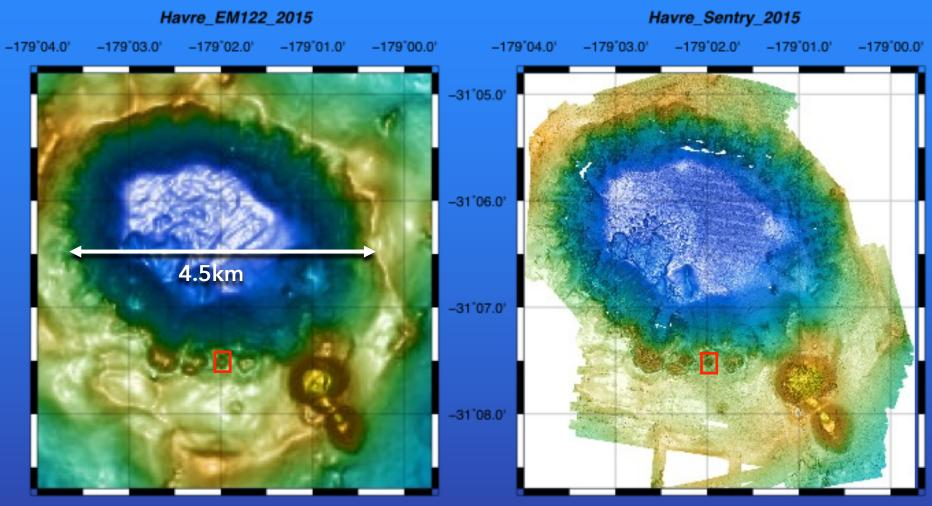




Successful dredge??



Sentry mapping capabilities – routine production of DEMs for submarine terrains




Adam Soule (WHOI) & Rebecca Carey (U. Tasmania)

Resolution comparison between shipboard multibeam & Sentry near-bottom multibeam

Havre_EM122_2015


Havre_Sentry_2015



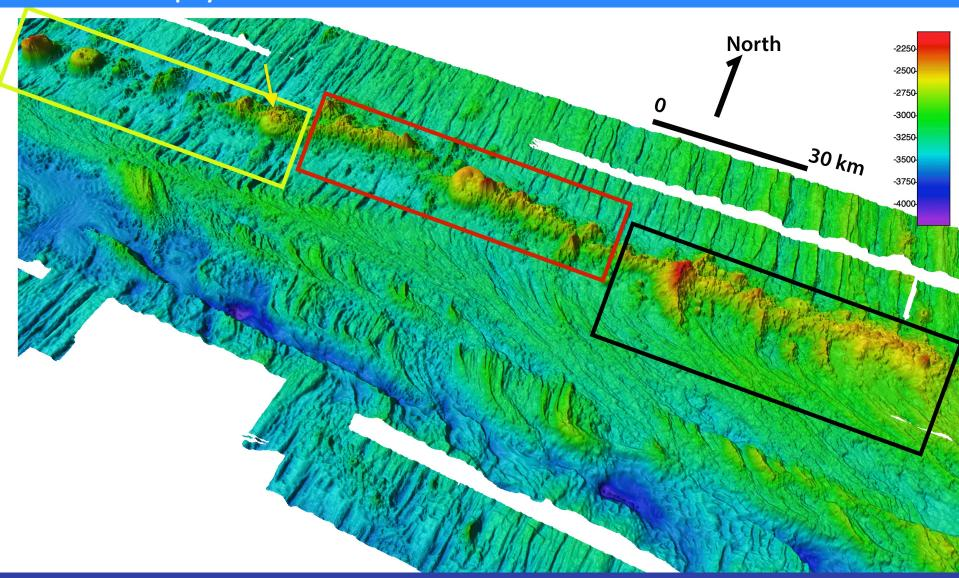


Adam Soule (WHOI) & Rebecca Carey (U. Tasmania)



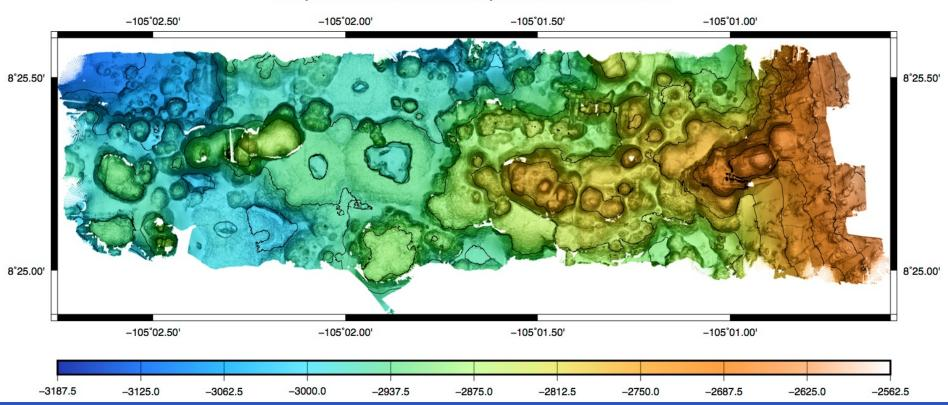


8° 20'N Seamount – EM122 multibeam from OASIS cruise Interplay between constructional volcanism and off-axis and R-T tectonics



Coral Seamount - Sentry 1-m bathymetry













- Need seafloor maps with bathymetric resolution that is relevant and appropriate to sampling strategy – AUV near-bottom mapping (do we have enough AUVs to have them be a routine pre-sampling data collection tool?)
- Need sampling techniques that provide accurate spatial and stratigraphic resolution to properly interpret geochemical results
- Routine navigation technologies for ship/vehicle/sampling devices
- Remote observational information prior to remote sampling –
 (e.g., camera tow/lowering prior to dredging)
- New tools to collect oriented samples from seafloor rock exposures – (e.g., manipulator held drills)